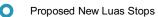
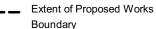


(OSGM02) Malin Head as defined by existing Project Control. All Co-ordinates are in Irish Transverse Mercator Grid (ITM) as defined by VRS active GNSS station Tallaght College (TLLG).

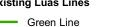
Proposed Scheme Alignment

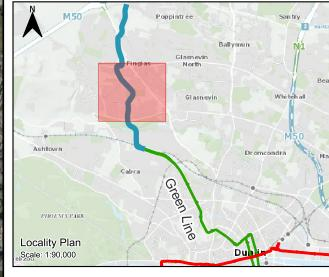




## **Existing Luas Lines**

Red Line





P02	30/08/24	Issued for Information	SM	AC	AC	ED
P01	06/08/24	S3 - Review & Comment	WM	PB	PB	ВОС
Rev.	Date	Suitability / Purpose	Drawn	Check'd	Rev'd	Appr'd

**BARRY**TRANSPORTATION



400m Disturbance Buffer



**FINGLAS** 

Map Figure 9-23 Wintering Bird Disturbance Buffers in the Farnham area for foraging months (400m November to March Inclusive)

Sheet 1 of 1

4	BT Project No.	21401		
12.1	Client Project No.	LDD101		

LDD101-BEV-GN-ROUT-XX-DR-LE-00063

This drawing is not to be used in whole or part other than the intended purpose and project as defined on this drawing. Refer to the contract for full terms and conditions.